Wotonga Offset Photo Monitoring April 2022

Millennium Mine 'Wotonga Offset Area'

NCA22R148371 16 December 2022











Kleinfelder Australia Pty Ltd

ABN: 23 146 082 500 B12, Harbour City Central, Mackay, QLD 4740 Phone +61 7 4957 5036 www.kleinfelder.com.au

> 16 December 2022 NCA22R148371

Department of Agriculture, Water and the Environment Environment Assessment Branch Department of Agriculture, Water and the Environment Canberra, ACT

Attention: Att. Mr David Calvert: A/g Assistant Secretary

Subject: EPBC 2009/4821 Year 9 Monitoring Report (April 2022) for Wotonga Offset

Area Management Plan Millennium Mine Expansion Project

Kleinfelder Australia Pty Ltd (Kleinfelder) have been engaged by M Mining Pty Ltd (M Mining) to complete the Year 9 Wet season photo monitoring of their environmental offset area that has been established on the Wotonga Pastoral Holding property, north-east of Moranbah in central Queensland. The offset area was established to comply with conditions of approval under the *Commonwealth Environment Protection and Biodiversity Conservation Act 1999* (EPBC Act) (EPBC 2009/4821) (**Appendix 1**). This letter demonstrates compliance with the monitoring requirements for Year 9 as described in the Wotonga Offset Area Management Plan (WOAMP) (Ecofund 2013). Offset property details are provided in **Appendix 2**.

The offset area consists of an active management area and a passive management area. The active management area contains the target regional ecosystem 11.9.5 *Acacia harpophylla* and/or *Casuarina cristata* open forest on fine-grained sedimentary rocks.

1 PERMANENT PHOTO-MONITORING SITES

Photo-monitoring Points were established within the offset area in August 2015. The locations of the Photomonitoring Points are shown in **Table 1** and in **Figure 1**. Directional photos for April 2022, in order of north, east, south and west, taken from the Photo-monitoring Points are shown in **Plate 1** to Plate 6. A sample photo from each point in the same direction at each sampling period is shown in **Appendix 3**. Semi-permanent metal star pickets were at each photo monitoring point to ensure replicates are taken from the same locations and observed to be in good order.



Table 1: Table 2 Coordinates for Photo-monitoring Points.

Photo-monitoring Point	Easting	Northing
PM01	624,951	7,590,122
PM02	624,779	7,590,533
PM03	624,576	7,5903,71
PM04	624,278	7,589,864
PM05	624,292	7,589,503
PM06	624,293	7,589,194
PM07	623,720	7,589,438

Coordinates are in datum GDA94, MGA Zone 55 projection

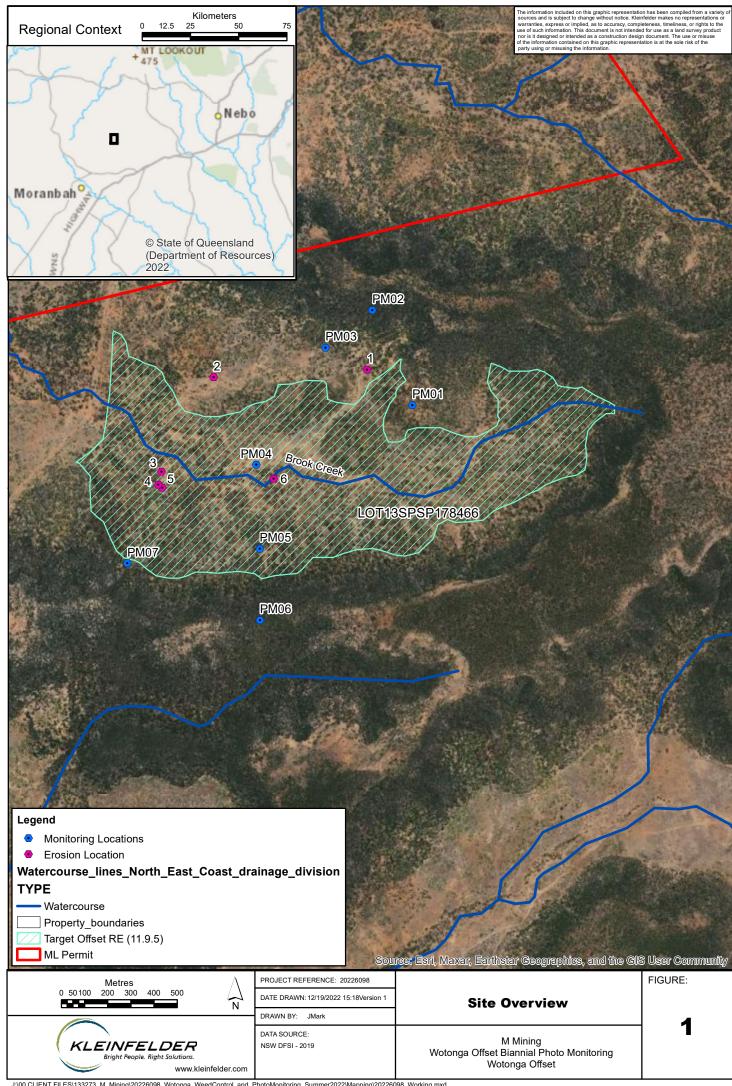






Plate 1: PM01 directional photos April 2022



Plate 2: PM02 directional photos April 2022





Plate 3: PM03 directional photos April 2022



Plate 4: PM04 directional photos April 2022





Plate 5: PM05 directional photos April 2022
PM06 directional photos April 2022 were lost however no change was observed onsite during this time



Plate 6: PM07 directional photos April 2022



2 VISUAL MONITORING

2.1 OVERVIEW

The status of the offset area was based on visual inspection that was completed on 22 April 2022, by Charlie Taylor (Ecologist) and Jarrad Gilbert (Field Technician) of Kleinfelder and was conducted at the end of the wet season.

This section includes the findings from the visual monitoring and any management actions required.

2.2 PERIMETER FENCING AND GATES

2.2.1 Outcomes

The offset area is to be fully fenced in accordance with the WOAMP and offset agreement. The fences present are a three-strand barb-wire type and are generally in good condition. The ridgeline forming the boundary of the offset to the north, east and west is providing a exclusion structure to cattle ingress.

Several gates are located around the offset perimeter. The two gates located on the western perimeter were inspected and appeared in good working order.

The cattle access point (Easting 623,956, Northing 7,590,823) in the saddle of the steep ridgeline at the northern section of the offset boundary still requires a fence to be erected **Figure 1**).

2.2.2 Further Actions

The boundary in the area of the cattle access point will need to be fenced. General fence maintenance is provided by the Offset Landowner. Installation of new fencing (approximately 300-800m depending on location agreed upon) may require a fencing contractor to complete. The Landowner should be consulted, and an agreement made between M Mining and The Landowner including but not limited too exact location of fencing, who is to construct the fence and type of fence. Gates should remain closed to exclude stock from the offset site.

2.3 NOXIOUS AND ENVIRONMENTAL WEEDS

2.3.1 Outcomes

Cenchrus ciliaris (Buffel Grass) and Megathyrsus maximus var maximus (Guinea Grass) were observed in varying densities throughout the offset area with native species including Heteropogon contortus (Black Spear grass), Aristida leptopoda (White Spear grass), Aristida caput- medusae (Many-headed Wiregrass), Themeda triandra (Kangaroo Grass) and Chloris divaricate (Slender Rhodes Grass) also present. Buffel Grass was particularly evident on the flat country within the Eucalyptus persistens, Triodia mitchellii open woodland on stripped margins of Cainozoic lateritic duricrust Regional Ecosystem with Guinea Grass observed along Brook Creek upper banks. Both species are known to outcompete native grass species and generate above ecosystem natural groundcover biomass levels.

Presence of Cactus species including *Harrisia martinii* (Harrisia Cactus) and *Opuntia tomentosa* (Velvety Tree Pear), both of which are restricted matter with the latter a Weed of National Significance occurred across site with multiple large individuals found across site having dropped cladodes on the surrounding areas.

During the visit to the Offset area to conduct the Photo monitoring Kleinfelder undertook an intensive four-day treatment of cactus species within the offset as well as targeting dense patches of Guinea Grass. Using GIS mapping acquired from the Weed Management Plan mapped individuals we targeted across the offset and treated by either chipping and hanging method or Basal barking with Access herbicide.

2.3.2 Further actions

Follow up treatment to target new growth individuals as well as follow up on the larger individuals that may need retreatment and treat any cladodes that have successfully reshot should be undertaken over the next 12-18 months. Consultation with the property owner to develop a holistic approach to treating exotic grasses should be undertaken before on-ground works are completed to ensure the approach is widely adopted and outcomes meet all parties needs and resources.







Plate 9: Large fruiting Velvety Tree Pear

EROSION AND AREAS WITH HIGH EROSION POTENTIAL

2.4.1 **Outcomes**

2.4

Monitoring of the erosion site showed that there had been minimal change since the previous inspection. This would indicate that the erosion has somewhat stabilised. Between October 2021 and April 2022 Wotonga received approximately 415 millimetres of rain (Bureau of Meteorology – Moranbah Airport Weather station). This is approximately 4/5th of the annual rainfall so it is likely any major erosion would most likely have occurred within the wet season.

The non-marine sediment-derived soils present within the offset site are highly susceptible to erosion. Erosion has occurred onsite due to both wind and water erosive forces and has been exacerbated by past land management practices including land clearing and grazing.

A large area of erosion, likely due to the loss of topsoil which is thin and susceptible to mobilisation which is a characteristic of the region and soil type, and concentrated water flow is present in the centre of the active offset area north of Brook Creek (PM04). The soil in the region is known to be sodic and highly erosive with the A and B horizons, particularly so. When topsoil is lost through land practices or earthmoving the subsoil rapidly mobilises with weak cohesive forces binding the soil resulting in rapid soil loss and continuing land degradation. Some organic matter has accumulated in the last 6 months in this area, which may further develop and improve the soil characteristics. The area should continue to be monitored as these conditions can be difficult to manage and require a systematic and pragmatic approach ensuring goals and outcomes can be achieved and mitigation measures do not negatively affect other environmental values or result in further erosion in other areas of the catchment. The low-nutrient nature of the soil then makes it difficult for vegetation to recolonise the area and active revegetation planting or seeding may be required.

Other areas of the site are affected by gully erosion. The gullies are well developed and could possibly need stabilising requiring only limited remediation works to the head cut. More detailed monitoring would provide valuable data to develop an appropriate mitigation plan.

Site **Notes** 1 Top of large erosion gully to the north of Brook Creek. 2 Scalded area. 3 Erosion head cut 1 of erosion gully south of Brook Creek. Erosion head cut 2 of erosion gully south of Brook Creek. 4 5 Erosion head cut 3 of erosion gully south of Brook Creek.

Table 2: Current Erosion Sites



2.4.2 Further actions

Erosion control activities have not been undertaken to date and are not currently planned to occur. Removal of livestock will lead to slow improvement of scalded areas as soil profiles develop and organic matter composition increases. Gully erosion may require more intense remediation possible including gully reshaping, geotextile placement, revegetation, or coir logs/timber check dams. Gully erosion should be monitored to ascertain if the gully is stable or active before any remediation works are considered (likely a further 12 months). This could be completed with high-accuracy GPS data or in field measurements with semi-permanent location marks (example Dumpy survey peg) and measuring tape.

2.5 BUSHFIRE FUEL LOADS

2.5.1 Outcomes

During the preceding wet season, a combined total of 415 mm was recorded from 20 October 2021 to 20 April 2022(Moranbah Airport Bureau of Meteorology). This has resulted in an increase in grass cover (particularly Buffel Grass). The bushfire fuel load is currently moderate across the site, which was to be expected as biomass from plant growth increases during the wet season (**Plate 1 - Plate 6** and **Appendix 3**). The site was assessed for biomass using the Futurebeef photo standards and methodology at each photo monitoring location.

The site scored moderate with an average of 1,345kg/ha of biomass with the lowest observation of 500kg/ha and the highest of 2,500 kg/ha. Futurebeef photographic guidelines used for estimating fuel loads across varying vegetation groups for the Wotonga Offset are as followed. Blue Grass & Wire Grass Photo Standards, Lancewood, Bendee, Rosewood & Spotted Gum Photo Standard, Eucalyptus Woodland Photo Standards and Buffel Grass Photo Standards were used as appropriate for each monitoring location.

2.5.2 Further actions

Continue to monitor and take management measures as required for the fire break along the western perimeter.

2.6 DAMAGE/DEGRADATION FROM PEST ANIMAL POPULATIONS

2.6.1 Outcomes

Evidence of *Canis lupus (Wild Dog)* and *Oryctolagus cuniculus* (Rabbit) was observed during this monitoring event within the creek on the western side of the Offset and previously.

Levels of activity observed were very low and it is likely pest animals are having a negligible on the health and structure of the offset vegetation and ecosystem. Wild dogs are likely to be using the offset as a refuge during the day while feeding in surrounding lands.

Anecdotal evidence suggests pest management has been undertaken by landholders and agistees over many years in the offset and on surrounding lands. Wild Dogs and Feral Pigs have been targeted particularly during calving season.

2.6.2 Further actions

Pest management (shooting) should be undertaken for two consecutive nights or equivalent to ensure populations are managed to acceptable levels. Should populations be observed to be increasing additional management could be required.

2.7 Success of Revegetation works

2.7.1 Outcomes

Active revegetation activities have not been undertaken to date and are not currently scheduled to occur. The vegetation is in good health with a number of native species present in each stratum. Further development of the vegetation structure is expected without the need for revegetation.

2.7.2 Further actions

No further actions required at this time.



2.8 GROUNDCOVER AND SIGNS OF LAND DEGRADATION DURING PULSE GRAZING

2.8.1 Outcomes

Cattle and evidence of cattle were observed within the offset area with higher concentrations observed along the northern side of Brook Creek where Buffel Grass is more dominant in a more open Box Eucalypt vegetation community preferred by browsing cattle. Presence of cattle will likely reduce the biodiversity and recruitment rate of the offset in its current condition.

2.8.2 Further actions

Discussion should be held with the landowner to determine fencing requirements and a fence installed along the north-western perimeter. This will allow cattle movement to be managed and excluded when grazing is deemed inappropriate.

3 SUMMARY

An inspection of the offset area was undertaken on 22 April 2022 for the purposes of visual monitoring according to Section 4 of the Wotonga Offset Area Management Plan.

Vegetation appeared in good health with some small impacts from pests and cattle incursion. Fencing issues were identified during this monitoring and discussions should be held with the landholder to identify a suitable solution for geography and site conditions. While the fuel load is currently moderate this is expected to decrease as biomass decreases in the dry season. Weed species were present in scattered to low densities in the active management area and did not appear to be having significant impacts on the ecological values. A weed management campaign was being undertaken at the time of the survey.

Sincerely,

Kleinfelder Australia Pty Ltd

Charlie Taylor

Junior Ecologist
Ecology
cdtaylor@kleinfelder.com
Mobile: 0497 275 230



4 REFERENCES

Ecofund. 2013. Wotonga Offset Area Management Plan Millennium Expansion Project. A report prepared for Peabody Energy Australia Pty Ltd.


Queensland Herbarium (2021) Regional Ecosystem Description Database (REDD). Version 12.1 (December 2021) (Queensland Department of Environment and Science: Brisbane)

Queensland Department of Agriculture and Fisheries (2017) Futurebeef. https://futurebeef.com.au/ Accessed 4th January 2022

Kleinfelder (2021) Wotonga Offset Photo Monitoring October 2021 A report prepared for M Mining (Millennium)



APPENDIX 1: CONDITIONS OF APPROVAL UNDER THE EPBC ACT



Approval

Millennium Expansion Project - EPBC No 2009/4821

This decision is made under sections 130(1) and 133 of the *Environment Protection and Biodiversity Conservation Act 1999*

Proposed action

Person to whom the approval is granted: Peabody Energy Australia Pty Ltd

Proponent's ACN(if applicable): 93 096 909 410

Proposed action

To extend the current open cut mining operation on the existing ML 70313 and additionally into two adjoining leases Mining LeaseApplication MLA 70401 "North Poitrel and Mineral Development Licence MDL 136 "Mavis Downs" 22km east of Moranbah and 16km south west of Coppabella in central Queensland as described in the referral received 27 March 2009 and the Millennium Expansion Project Environment Impact Statement dated December 2010 (see EPBC Act Referral 2009/4821)

Approval decision

Controlling Provision	Decision
Listed threatened species and communities (sections 18 & 18A)	Approved

conditions of approval

This approval is subject to the conditions specified below.

expiry date of approval

This approval has effect until 28 October 2031.

Decision-maker

name and position David Calvert

A/g Assistant Secretary

Environment Assessment Branch

date of decision

Conditions attached to the approval



1. To offset the impact to the Brigalow (Acacia harpophylla dominant and co-dominant) ecological community, the person taking the action must register a legally binding conservation mechanism (such as a Nature Refuge Agreement) over a minimum of 112.5 hectares of the Brigalow (Acacia harpophylla dominant and co-dominant) ecological community (the offset area) as identified in the offset management plan referred to in condition 2. The mechanism/s must provide enduring protection for protection for the offset area and be registered within 2 years of the date of this approval.

The conditions of the conservation mechanism must ensure that management actions are undertaken for the protection and enhancement of the Brigalow (Acacia harpophylla dominant and co-dominant) ecological community. The person taking the action must obtain agreement from any third parties responsible for management actions and provide details of the responsible parties, including their position or status as a separate contractor, to the **department**.

2. To offset the impacts to the Brigalow (Acacia harpophylla dominant and codominant)ecological community, the person taking the action must submit to the **Minister** for approval an Offset Management Plan within 12 months of the date of this approval.

This Offset Management Plan must include, at a minimum, the following information:

- a. the desired outcomes/objectives of implementing the plan;
- b. details of Brigalow (Acacia harpophylla dominant and co-dominant)
 endangered ecological community offset areas, including a textual
 description and map to clearly define the location and boundaries of the offset
 area. Thismust be accompanied with the offset attributes and a shapefile;
- c. details of management actions to protect and enhance the extent and condition of the threatened species habitat values including rehabilitation, weed control, fire management, erosion and sediment control, management oflivestock and restrictions on access, within the offset area;
- d. the timing, responsibilities and performance criteria for such actions:
- e. a monitoring plan including ecological surveys that must be undertaken to assess the success of the management measures against Identified milestones and objectives;
- f. a process to report, to the **department**, the management actions undertaken in the offset areas and the outcome of those actions, including identifying any need for improved management;
- g. a description of the potential risks to successful management and rehabilitation in the offset areas, and a description of the contingencymeasures that would be implemented to mitigate these risks; and,
- details of parties responsible for monitoring, reviewing and implementing theplan.

The Offset Management Plan must be implemented.

- 3. Before Impacting or removing any EPBC listed ecological community or species, the person taking the action must provide to the **Minister** a Threatened Flora and Fauna Species and Ecological Communities Management Plan. The Plan must contain, but is not limited to, the following:
 - a. Management actions relating to EPBC listed species; and
 - b. Mitigation actions relating to EPBC listed species.

The Threatened Flora and Fauna Species and Ecological Communities ManagementPlan must be implemented. This plan may be made publicly available on the internet by the **department**.

Note: Condition 8 provides that, if the **Minister** believes that it is necessary or desirable for the better protection of the environment, the **Minister** may require the person taking the action to make, within a period specified by the **Minister**, revisions to a plan required under these conditions.



- Within 14 days from the commencement of construction, the person taking the action must advise the department in writing of the actual date of commencement of construction.
- 5. Within three months of every 12 month anniversary of the commencement of construction, the person taking the action must publish a report on their website addressing compliance with each of the conditions of this approval, including implementation of any management plans as specified in the conditions. Documentary evidence providing proof of the date of publication and non-compliance with any of the conditions of this .approval must be provided to the department at thesame time as the compliance report is published.
- 6. Upon the direction of the **Minister**, the person taking the action must ensure that an independent audit of compliance with the conditions of approval is conducted and a report submitted to the **Minister**. The independent auditor must be approved by the **Minister** prior to the commencement of the audit. Audit criteria must be agreed to bythe **Minister** and the audit report must address the criteria to the satisfaction of the **Minister**.
- 7. If the person taking the action wishes to carry out any activity otherwise than in accordance with the Plans referred to in conditions 2 and 3, as specified in the conditions, the person taking the action must submit to the **department** for the **Minister's** written approval a revised version of that plan. The varied activity shall notcommence until the **Minister** has approved the revised plan in writing. If the **Minister**approves the revised plan, that plan must be implemented in place of the plan originally approved.
- 8. If the **Minister** believes that it is necessary or convenient for the better protection of listed threatened species and communities to do so, the **Minister** may request that the person taking the action make specified revisions to plans specified in the conditions and submit the revised plan for the **Minister's** written approval. The persontaking the action must comply with any such request. The revised plan must be implemented. Unless the **Minister** has approved the revised plan then the person taking the action must continue to implement the original plan.
- 9. If, at any time after 5 years from the date of this approval, the person taking the action has not substantially commenced the action, then the person taking the action must not substantially commence the action without the written agreement of the **Minister.**
- 10. The person taking the action must maintain accurate records substantiating all activities and outcomes associated with or relevant to the above conditions of approval, including measures taken to implement the management plans required bythis approval, and make them available upon request to the **department**.
 - Such records may be subject to audit by the **department** or an independent auditor in accordance with section 458 of the EPBC Act, or used to verify compliance with the conditions of approval. Summaries of audits will be posted on the **department's** website. The results of audits may also be publicised through the general media.

Note: To avoid doubt, if a condition of a State (OLD) approval held by the proponent requires a plan relating to EPBC-listed species the proponent may simultaneously meet the relevant requirements of these conditions by submitting a single plan.

Definitions



Department - the Australian Government Department responsible for the *EnvironmentProtection and Biodiversity Conservation Act 1999.*

Minister - the Minister administering the *Environment Protection and Biodiversity Conservation Act 1999.*

Shapefile -means an ESRI Shapefile containing '.shp', '.shx' and '.dbf files and other files capturing attributes of the Offset Area, including the shape, EPBC reference ID number and EPBC protected matters present at the relevant site. Attributes should also be captured in '.xis' format.

Offset attributes -mean an '.xis' file capturing relevant attributes of the Offset Area, including the EPBC reference ID number, the physical address of the offset site, coordinates of the boundary points in decimal degrees, the EPBC protected matters that the offset compensatesfor, any additional EPBC protected matters that are benefiting from the offset, and the size of the offset in hectares.

Commencement of construction- means any preparatory works required to be undertaken including clearing vegetation, the erection of any onsite temporary structures and the use of heavy duty equipment for the purpose of breaking the ground for mining, buildings or infrastructure.



APPENDIX 2: WOTONGA OFFSET DETAILS

Departmental Reference Details


Reference and Assessment Details				
Queensland Departmental Reference No: MIN10034430	Queensland Offset ID: TBA			
Property Address: Wotonga Pastoral Holding, Ellensfield Road, Burton, Queensland				
Real property description: Lot 13 on SP178466				
Tenure: Leasehold	Primary local government area: Isaac RegionalCouncil			

Offset Area Details

Landholder Details			
Registered Lot on Plan: Lot 13 on SP178466			
Registered Owner/s on Title: State of Queensland			
Lessee: Malcolm Burston			
Business/Company name (ABN/CAN): ABN: 33 229 398 728			
Phone number: -	Mobile Phone: +61 (4) 407 168 013		
Fax number: -	Contact person: Malcom Burston		
Email: malburston.pl@bigpond.com			
Postal address: 162 Geebung Station Road, Kuttabul, QLD, 4741			

APPENDIX 3: PHOTO-MONITORING SAMPLE DIRECTION FOR ALL SURVEYS

PM01 sample photos (northerly) for each monitoring event since August 2015 (Regional Ecosystem 11.7.3)



May 2017 August 2017 June 2018

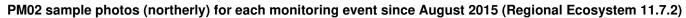








April 2022





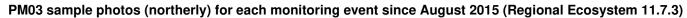
May 2017 August 2017 June 2018







April 2022














April 2022









December 2020 May 2021 October 2021





April 2022

PM05 sample photos (northerly) for each monitoring event since August 2015 (Regional Ecosystem 11.9.5)













May 2017 August 2017 June 2018









 September 2018
 June 2019
 June 2020





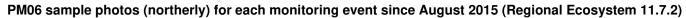


December 2020 May 2021 October 2021





April 2022













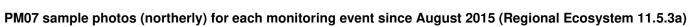
 September 2018
 June 2019
 June 2020








December 2020 May 2021 October 2021









September 2018 June 2019 June 2020







December 2020 May 2021 October 2021





April 2022







